

India Meteorological Department (Ministry of Earth Sciences)

BULLETIN NO. 9 (BOB/03/2022)

DATED: 08.05.2022

TIME OF ISSUE: 2215 HOURS IST

FROM: INDIA METEOROLOGICAL DEPARTMENT (FAX NO. 24643965/24699216/24623220)

TO: CONTROL ROOM, NDM, MINISTRY OF HOME AFFAIRS (FAX.NO. 23093750)

CONTROL ROOM NDMA (FAX.NO. 26701729)

CABINET SECRETARIAT (FAX.NO.23012284, 23018638)

PS TO HON'BLE MINISTER FOR S & T AND EARTH SCIENCES (FAX

NO.23316745)

SECRETARY, MOES (FAX NO. 24629777)

H.Q. (INTEGRATED DEFENCE STAFF AND CDS) (FAX NO. 23005137/23005147)

DIRECTOR GENERAL, DOORDARSHAN (23385843)

DIRECTOR GENERAL, AIR (23421105, 23421219)

PIB MOES (FAX NO. 23389042)

UNI (FAX NO. 23355841)

D.G. NATIONAL DISASTER RESPONSE FORCE (NDRF) (FAX NO. 26105912, 2436 3260)

DIRECTOR, PUNCTUALITY, INDIAN RAILWAYS (FAX NO. 23388503)

ADMINISTRATOR, ANDAMAN & NICOBAR ISLANDS (FAX NO. 03192- 232656)

CHIEF SECRETARY, TAMIL NADU (FAX NO 044-25672304)

CHIEF SECRETARY, PUDUCHERRY (FAX NO 0413-2334145)

CHIEF SECRETARY, ANDHRA PRADESH (FAX NO. 0863-2441029, 08645-246600)

CHIEF SECRETARY, ODISHA (FAX NO. 0674-2536660)

CHIEF SECRETARY, WEST BENGAL (FAX NO. 033-22144328)

Sub: Severe Cyclonic Storm 'ASANI' over Southeast and adjoining Eastcentral Bay of Bengal

The Severe Cyclonic Storm 'Asani' (pronounced as Asani) over Southeast and adjoining Eastcentral Bay of Bengal moved nearly northwestwards with a speed of 14 kmph during past 06 hours and lay centered at 2030 hours IST of today, the 08th May, over Southeast and adjoining Eastcentral Bay of Bengal, near latitude 12.4°N and longitude 87.9°E, about 640 km west-northwest of Car Nicobar (Nicobar Islands), 530 km west of Port Blair (Andaman Islands), 770 km southeast of Visakhapatnam (Andhra Pradesh) and 850 km south-southeast of Puri (Odisha).

It is very likely to move northwestwards till 10th May night and reach Westcentral and adjoining Northwest Bay of Bengal off North Andhra Pradesh & Odisha coasts. Thereafter, it is very likely to recurve north-northeastwards and move towards Northwest Bay of Bengal off Odisha coast.

Forecast track and intensity are given in the following table:

Date/Time(IST)	Position (Lat. ⁰ N/ long. ⁰ E)	Maximum sustained surface wind speed (Kmph)	Category of cyclonic disturbance
08.05.22/2030	12.4/87.9	90-100 gusting to 110	Severe Cyclonic Storm
08.05.22/2330	13.1/87.7	95-105 gusting to 115	Severe Cyclonic Storm
09.05.22/0530	14.1/87.3	100-110 gusting to 120	Severe Cyclonic Storm
09.05.22/1130	14.9/86.8	105-115 gusting to 125	Severe Cyclonic Storm
09.05.22/1730	15.4/86.5	105-115 gusting to 125	Severe Cyclonic Storm
10.05.22/0530	16.4/85.9	95-105 gusting to 115	Severe Cyclonic Storm
10.05.22/1730	17.2/85.5	90-100 gusting to 110	Severe Cyclonic Storm
11.05.22/0530	17.9/85.4	80-90 gusting to 100	Cyclonic Storm
11.05.22/1730	18.4/85.6	70-80 gusting to 90	Cyclonic Storm
12.05.22/0530	18.9/86.0	60-70 gusting to 80	Cyclonic Storm
12.05.22/1730	19.3/86.6	50-60 gusting to 70	Deep Depression

Warnings:

(i) Rainfall (warning graphics enclosed)

10th May: Light to moderate rainfall at a few places with heavy rainfall at isolated places is likely over coastal Odisha and adjoining areas of north coastal Andhra Pradesh from 10th evening.

11th May: Light to moderate rainfall at a few places with heavy rainfall at isolated places is likely over coastal Odisha and adjoining coastal areas of north Andhra Pradesh and West Bengal.

12th May: Light to moderate rainfall likely at a few places with **heavy rainfall** at isolated places is likely over coastal areas of Odisha and West Bengal.

(ii) Wind warning

- **8th May**: Gale wind speed reaching 90-100 kmph gusting to 110 kmph is likely to prevail over Southeast and adjoining central Bay of Bengal and it would gradually increase becoming 95-105 kmph gusting to 115 kmph over the same region. Squally wind speed reaching 40-50 kmph gusting to 60 kmph is likely over Andaman Islands.
- ▶ **9**th **May**: Gale wind speed reaching 105-115 kmph gusting to 125 kmph is likely to prevail over central parts of Bay of Bengal.
- ➤ 10th May: Gale wind speed reaching 95-105 kmph gusting to 115 kmph is likely to prevail around the system center over Westcentral and adjoining Northwest Bay of Bengal. Squally wind speed reaching 40-50 kmph gusting to 60 kmph is likely along and off north Andhra Pradesh coast.
- ➤ 11th May: Gale wind speed reaching 80-90 kmph gusting to 100 kmph is likely to prevail over northwest and adjoining Westcentral Bay of Bengal. Squally wind speed reaching 40-50 kmph gusting to 60 kmph is likely along and off Odisha and adjoining north Andhra Pradesh coasts.
- ▶ 12th May: Gale wind speed reaching 60-70 kmph gusting to 80 kmph is likely to prevail over northwest Bay of Bengal. Squally wind speed reaching 40-50 kmph gusting to 60 kmph is likely along and off Odisha coast.

(iii) Sea condition

- 8th May: Sea condition is very likely to become high to very high over Southeast & adjoining central Bay of Bengal. The sea condition is likely to be rough over Andaman Sea.
- 9th May: Sea condition is likely to become very high over central parts of Bay of Bengal.

- 10th May: Sea condition is likely to become very high over Westcentral & adjoining Northwest Bay of Bengal.
- 11th May: Sea condition is likely to become high to very high over Northwest and adjoining Westcentral Bay of Bengal.
- 12th May: Sea condition is likely to become high to very rough over Northwest Bay of Bengal.

(iv) Fishermen Warning (Graphics enclosed)

- Fishermen are advised not to venture into Southeast and adjoining central parts of Bay of Bengal & Andaman Sea on 8th May.
- Fishermen are advised not to venture into central parts of Bay of Bengal on 9th, into westcentral Bay of Bengal on 9th & 10th and into Northwest Bay of Bengal during 10th to 12th May.
- Fishermen out at sea are advised to return to coast.

(v) ACTION SUGGESTED for Andaman and Nicobar Islands on 8th May

- > Total suspension of fishing and tourism activities.
- > Check for traffic congestion on your route before leaving for your destination.
- Follow any traffic advisories that are issued in this regard.
- Avoid going to areas that face the water logging problems often.
- Avoid staying in vulnerable structure.
- Regulate off-shore activities.

The system is under continuous surveillance and the next bulletin will be issued at 0230 hours IST of tomorrow, the 09th May, 2022.

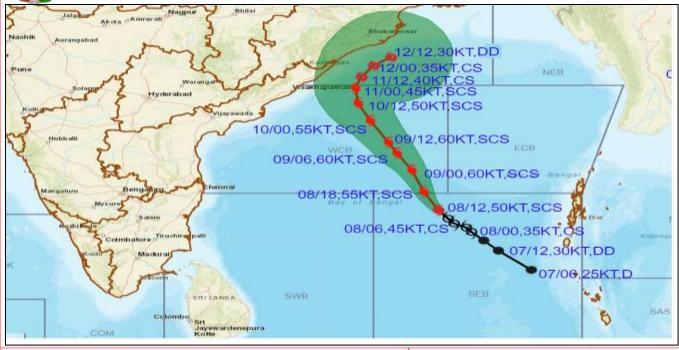
(Krishna Mishra) Scientist-C, RSMC, New Delhi

Copy to: ACWC Kolkata/ ACWC Chennai/ CWC Bhubaneswarr/CWC Vishakhapatnam/MO Port Blair

LEGEND: **Heavy Rainfall**: 64.5 to 115.5mm, **Very Heavy Rainfall**: 115.6 to 204.4mm **Most Places**: more than 76% of total stations, **Isolated Places**: Less than 25% of total



FORECAST TRACK AND INTENSITY OF SEVERE CYCLONIC STORM 'ASANI' ALONGWITH CONE OF UNCERTAINTY OVER SOUTHEAST AND ADJOINIG EASTCENTRAL BAY OF BENGAL BASED ON 1200 UTC OF 8TH MAY 2022



DATE/TIME IN UTC
IST-UTC + 0530
L: LOW PRESSURE AREA
WML: WELL MARKED LOW PRESSURE AREA
D: DEPRESSION (17-27 KT)
DD: DEEP DEPRESSION (28-33 KT)
CS: CYCLONIC STORM (34-47 KT)
SCS: SEVERE CYCLONIC STORM (48-63KT)
VSCS: VERY SEVERE CYCLONIC STORM (64-89 KT)
ESCS: EXTREMELY SEVERE CYCLONIC STORM (90-119 KT)
SuCS: SUPER CYCLONIC STORM (20 KT)

9	34-47 KT
9	≥ 48 KT
	OBSERVED TRACK
	FORECAST TRACK
	CONE OF UNCERTAINTY

LESS THAN 34 KT

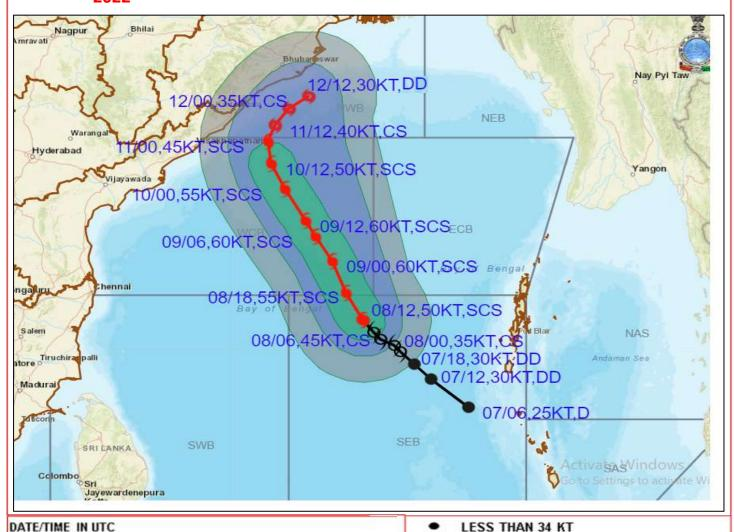
STATIONS	DISTANCE(KM) AND DIRECTION FROM STATIONS				
STATIONS	08.05.22/1200	09.05.22/1200	11.05.22/1200		
CAR NICOBAR	610,NW	960,NW	1250,NW		
PORT BLAIR	500,W	770,WNW	1040,NW		
VISHAKHAPATNAM	810,SE	410,SE	240,ENE		
PURI	880,SSE	480,S	150,S		

Forecast distance (km) and direction of the centre from nearest 5 coastal stations									
Forecast Date and Time	Lead Period	Lat	Lon	Station 1	Station 2	Station 3	Station	ո 4	Station 5
08.05.22/1200	0	12.2	88	PORT BLAIR (495,W)	HUT BAY (508,WNW)	LONG ISLAND (515,W)	MAYA BANDA	R (519,W)	CAR NICOBAR (609,NW)
08.05.22/1800	6	13.1	88	MAYA BANDAR (566,W)	PORT BLAIR (568,WNW)	LONG ISLAND (573,W)	HUT BAY (59	8,WNW)	VISHAKHAPATNAM/ WALTAIR (695,SE)
09.05.22/0000	12	14.1	87	KALINGAPATAM (580,SE)	VISHAKHAPATNAM/ WALTAIR (585,SE)	VISHAKHAPATNAM (588,SE)	MAYA BAI (622,WN		TUNI (624,SE)
09.05.22/0600	18	14.9	87	KALINGAPATAM (476,SE)	VISHAKHAPATNAM/ WALTAIR (486,SE)	VISHAKHAPATNAM (488,SE)	GOPALPUR (527,SSE)	TUNI (530,ESE)
09.05.22/1200	24	15.4	87	KALINGAPATAM (413,SE)	VISHAKHAPATNAM/ WALTAIR (426,SE)	VISHAKHAPATNAM (428,SE)	GOPALPUR (463,SSE)	TUNI (474,ESE)
10.05.22/0000	36	16.4	86	KALINGAPATAM (286,SE)	VISHAKHAPATNAM/ WALTAIR (311,ESE)	VISHAKHAPATNAM (313,ESE)	GOPALPUR (337,SSE)	TUNI (372,ESE)
10.05.22/1200	48	17.2	86	KALINGAPATAM (192,SE)	GOPALPUR (239,SSE)	VISHAKHAPATNAM/ WALTAIR (240,ESE)	VISHAKHAP (241,ES		PURI (291,S)
11.05.22/0000	60	17.9	85	KALINGAPATAM (142,ESE)	GOPALPUR (162,SSE)	PURI (216,SSW)	VISHAKHAPATN	IAM (224,E)	VISHAKHAPATNAM/ WALTAIR (224,E)
11.05.22/1200	72	18.4	86	GOPALPUR (123,SE)	KALINGAPATAM (155,E)	PURI (158,S)	BHUBANESHW	AR (207,S)	CUTTACK (233,S)
12.05.22/0000	84	18.9	86	PURI (102,S)	GOPALPUR (124,ESE)	BHUBANESHWAR (151,S)	PARADIP (CWR)	(172,SSW)	CUTTACK (175,S)
12.05.22/1200	96	19.3	87	PURI (99,SE)	PARADIP (CWR) (112,S)	BHUBANESHWAR (133,SE)	CUTTACK (1	47,SSE)	CHANDBALI (166,S)

N:NORTH, NNE:NORTH-NORTHEAST, NE:NORTHEAST, ENE:EAST-NORTHEAST, E:EAST, SE:SOUTHEAST, SSE:SOUTH-SOUTHEAST, S:SOUTH, SSW:SOUTH-SOUTHWEST, SW:SOUTHWEST, WSW:WEST-SOUTHWEST, W:WEST, WNW:WEST-NORTHWEST, NW:NORTH-NORTHWEST



FORECAST TRACK AND INTENSITY ALONGWITH QUADRANT WIND DISTRIBUTION FOR SEVERE CYCLONIC STORM 'ASANI' OVER SOUTHEAST AND ADJOINING EASTCENTRAL BAY OF BENGAL BASED ON 1200 UTC OF 8TH MAY 2022



DATE/TIME IN UTC
IST=UTC + 0530
L: LOW PRESSURE AREA
WML: WELL MARKED LOW PRESSURE AREA
D: DEPRESSION (17-27 KT)
DD: DEEP DEPRESSION (28-33 KT)
CS: CYCLONIC STORM (34-47 KT)
SCS: SEVERE CYCLONIC STORM (48-63KT)
VSCS: VERY SEVERE CYCLONIC STORM (64-89 KT)
ESCS: EXTREMELY SEVERE CYCLONIC STORM (90-119 KT)

SuCS: SUPER CYCLONIC STORM (≥ 120 KT)

CONE OF UNCERTAINTY

AREA OF MAXIMUM SUSTAINED WIND SPEED:

28-33 KT (52-61 KMPH)

34-49 KT (62-91 KMPH)

50-63 KT (92-117 KMPH)

≥ 64 KT (≥118 KMPH)

OBSERVED TRACK

FORECAST TRACK


34-47 KT

≥ 48 KT

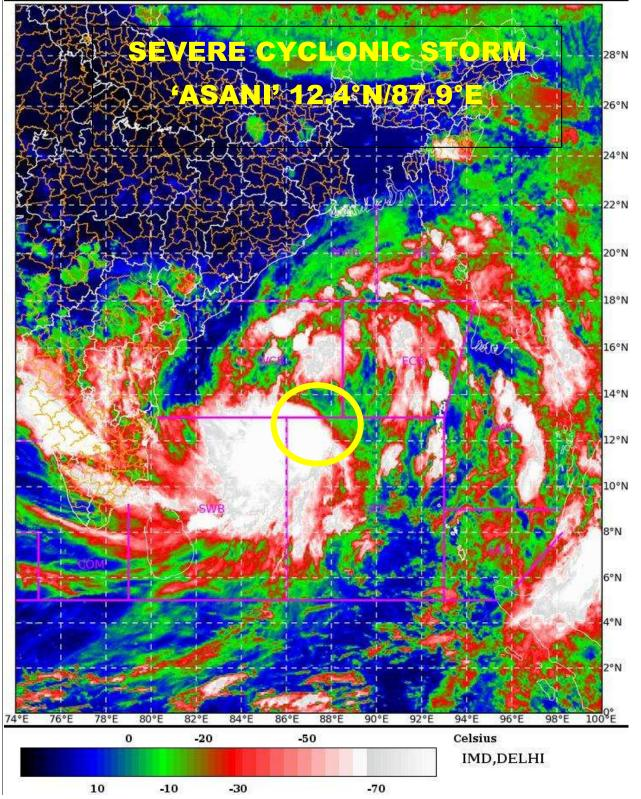
IMPACT OVER THE SEA				
MSW (knot/kmph)	Impact	Action		
28-33 (52-61)	Very rough seas	Total suspension of fishing operations		
34-49 (62-91)	High to very high seas	Total suspension of fishing operations		
50-63 (92-117)	Very high seas	Total suspension of fishing operations		
≥ 64 (≥118)	Phenomenal	Total suspension of fishing operations		

SAT: INSAT-3D IMG IMG_TIR1_TEMP 10.8 um

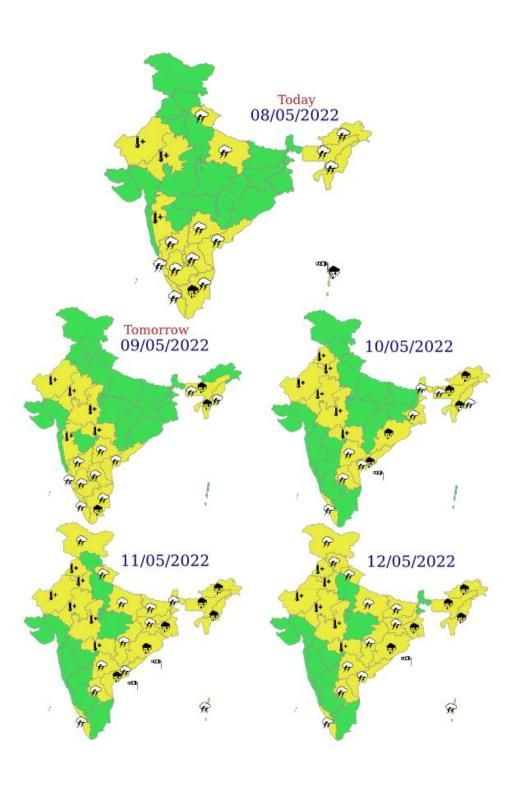
08-05-2022/(1530 to 1556) GMT 08-05-2022/(2100 to 2126) IST



L1C Mercator



Heavy rainfall warning Graphics







INDIA METEOROLOGICAL DEPARTMENT FISHERMAN WARNING FOR BAY OF BENGAL AND ARABIAN SEA

